Hack your Routes:

UDI Workshop





What we will be doing today?

1. Assigning locations to groups.

2. Designing and creating a 3D model

3. Sharing 3D model with the class

4. Voting for the favorite idea!



Location 1: 12 Avenue

Location 2: 13 Avenue

Location 3: 10th Street

Location 4: Intersection 13 Ave. and 10th St.

Location 5: 8th Street





Team 12 Avenue





Team 13 Avenue





Team 10th Street





Team Intersection





Team 8th Street



1: Team 12 Avenue

2: Team 13 Avenue

3: Team 10th Street

4: Team Intersection

5: 8th Street






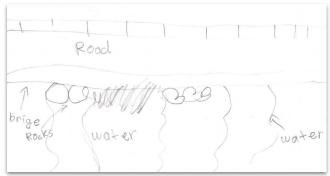





Hack your Routes: UDI Workshop/Materials















thomson play ground because its really sun





Your favorite places to walk/bike:

Prince's Island Park, Louise Bridge, Central Memorial Park, Lougheed House, Thompson Park, Barb Scott Park, Bow River, Bowness Park and Banff.

Why?

They are peaceful and quiet places. Also they are fun and full of people. They smell like flowers and food. They have areas where you can talk, play, swim and where you can hear bikes pedaling. Where you can also hear the sound of leaves rustling in the wind.

While you are designing, keep in mind...

Who is going to use your design and how?

What activities are going to happen there?

What design features can be included so you feel warm, safe, entertained, and happy? and **where?**

Let's build the model!



(You have 30 min. to redesign your location)

Describe your ideas and share with us...

Where is your design work being done?

What are you trying to change at this location?

What are you proposing as design changes?

Why are you proposing those design changes?

Who will be using this space you've re-designed?

How will the use of this space change as a result of the changes you're proposing?

Time to vote! Which proposal is your favourite? (You can't vote for your own)

Thank you!